25/02/2020

Dear Occupier,

Cardiff Cycleways Consultation CW4.1: Bute Park to Western Avenue

Cardiff Council are developing proposals for five Cycleways as an exemplar for all ages and abilities cycling, to connect communities to major destinations across the city, including the City Centre and Cardiff Bay.

Cycleways will provide continuous routes that are intuitive and comfortable to use and segregated from motor vehicles and pedestrians where needed.

Cycleway 4: City Centre to North West Cardiff

Cycleway 4 will provide a route from the city centre to North West Cardiff. The route will adjoin a cycle way on Castle Street – CW2 – due to start construction later this year as part of clean air plans. Destinations served by Cycleway 4 will include

- City Centre
- Bute Park
- Sophia Gardens
- National Express coach station
- Sports Wales National Centre
- Sophia Gardens Cricket Ground
- Cardiff Riding School
- Cardiff Metropolitan University
- Llandaff Village
- Danescourt Rail Station
- Plas Dŵr Development

The route has been designed to avoid the need for loss of trees.

Lighting will need to be installed along certain stretches to ensure user safety and use throughout winter months. Assessment of different lighting technology is being considered. Any solution will be subject to full ecological surveys.

Cycleway 4 Phase 1: Bute Park to Western Avenue

The first phase of Cycleway 4 will improve cycle facilities through Sophia Gardens and Llandaff Fields to Western Avenue. A summary of scheme proposals is set out below.

<u>Taff Trail link improvement</u>

Existing path to be converted to 4m cycleway and 2m footway Crossing of existing road with cycle and pedestrian priority 4m cycleway and 2m footway to run adjacent to existing road

Sophia Gardens car park/National Express coach station area Potential link to National Express coach station Pedestrian link to Sophia Gardens car park

Sophia Close roundabout

Parallel cycle/zebra crossing on existing road.

Access to Welsh Institute of Sport via zebra crossing over carriageway and cycleway. Car park one way system to be reversed to reduce conflict. Shared use link to Taff Trail to be widened to 4m. West of roundabout, cycleway joins existing carriageway.

Sophia Close roundabout to Cardiff Riding School

Cycleway runs on the existing road.

Cardiff Riding School to Western Avenue

Cycleway moves off road to avoid increased motor traffic at Cardiff Riding School. Cycleway joins existing shared use path on Western Avenue.

How to respond

Full details, including scheme drawings and how to respond, are available in the consultation pack, which is available online at www.cardiff.gov.uk/cycleways or can be requested by email to transportpolicy@cardiff.gov.uk or telephone on 029 2233 0150.

If you have any questions about the proposals, please email <u>transportpolicy@cardiff.gov.uk</u> or telephone 029 2233 0150.

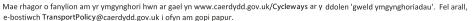
Yours faithfully, Dave Thomas

Transport Policy
Cardiff Council

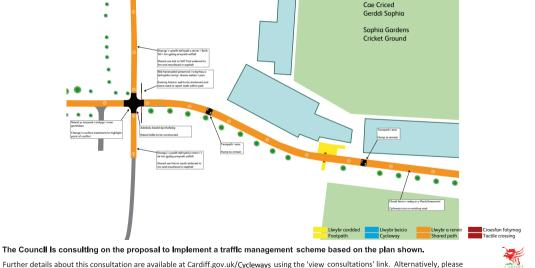
City Operations Rm 301, County Hall, Cardiff, CF10 4UW Tel: 029 2233 01500150 E-mail – transportpolicy@cardiff.gov.uk

Mae'r Cyngor yn ymgynghori ar y cynnig i welthredu cynllun rheoli traffig yn selliedig ar y cynllun.

e-mail TransportPolicy@caerdydd.gov.uk to request a paper copy.



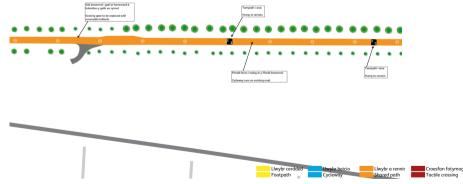




Mae'r Cyngor yn ymgynghorl ar y cynnig i welthredu cynllun rheoli traffig yn seilledig ar y cynllun.

Mae rhagor o fanylion am yr ymgynghori hwn ar gael yn www.caerdydd.gov.uk/Cycleways ar y ddolen 'gweld ymgynghoriadau'. Fel arall, e-bostiwch TransportPoli cy@caerdydd.gov.uk i ofyn am gopi papur.





The Council is consulting on the proposal to implement a traffic management scheme based on the plan shown.



Mae'r Cyngor yn ymgynghorl ar y cynnig i weithredu cynllun rheoli traffig yn seiliedig ar y cynllun.

Mae rhagor o fanylion am yr ymgynghori hwn ar gael yn www.caerdydd.gov.uk/Cycleways ar y ddolen 'gweld ymgynghoriadau'. Fel arall, e-bostiwch TransportPolicy@caerdydd.gov.uk i ofyn am gopi papur.









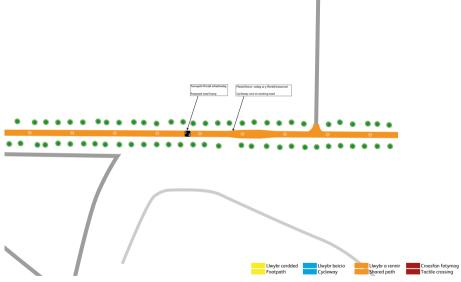
The Council is consulting on the proposal to implement a traffic management scheme based on the plan shown.



Mae'r Cyngor yn ymgynghori ar y cynnig i welthredu cynllun rheoli traffig yn selliedig ar y cynllun.

Mae rhagor o fanylion am yr ymgynghori hwn ar gael yn www.caerdydd.gov.uk/Cycleways ar y ddolen 'gweld ymgynghoriadau'. Fel arall, e-bostiwch TransportPolicy@caerdydd.gov.uk i ofyn am gopi papur.

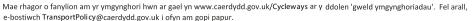




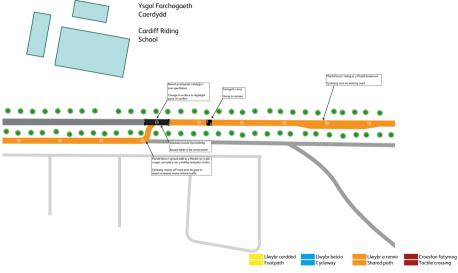
The Council is consulting on the proposal to implement a traffic management scheme based on the plan shown.



Mae'r Cyngor yn ymgynghorl ar y cynnlg I welthredu cynllun rheoli traffig yn selliedig ar y cynllun.







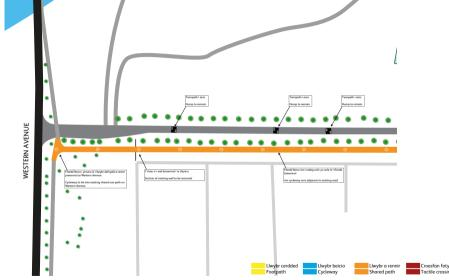
The Council is consulting on the proposal to implement a traffic management scheme based on the plan shown.



Mae'r Cyngor yn ymgynghorl ar y cynnig i welthredu cynllun rheoli traffig yn seiliedig ar y cynllun.

Mae rhagor o fanylion am yr ymgynghori hwn ar gael yn www.caerdydd.gov.uk/Cycleways ar y ddolen 'gweld ymgynghoriadau'. Fel arall, e-bostiwch TransportPolicy@caerdydd.gov.uk i ofyn am gopi papur.





The Council is consulting on the proposal to implement a traffic management scheme based on the plan shown.

